

India Meteorological Department (Ministry of Earth Sciences)

HOURLY UPDATE ON EXTREMELY SEVERE CYCLONIC STORM '**TAUKTAE**' OVER EASTCENTRAL & ADJOINING NORTHEAST ARABIAN SEA

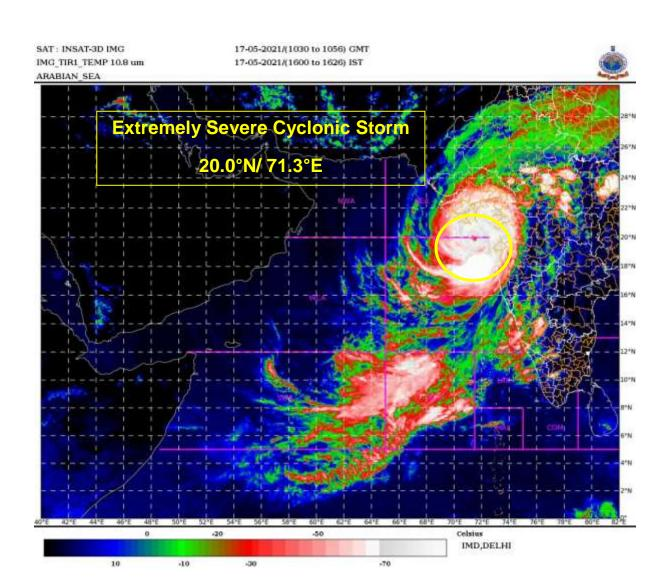
BULLETIN NO. 07

DATE: 17-05-2021

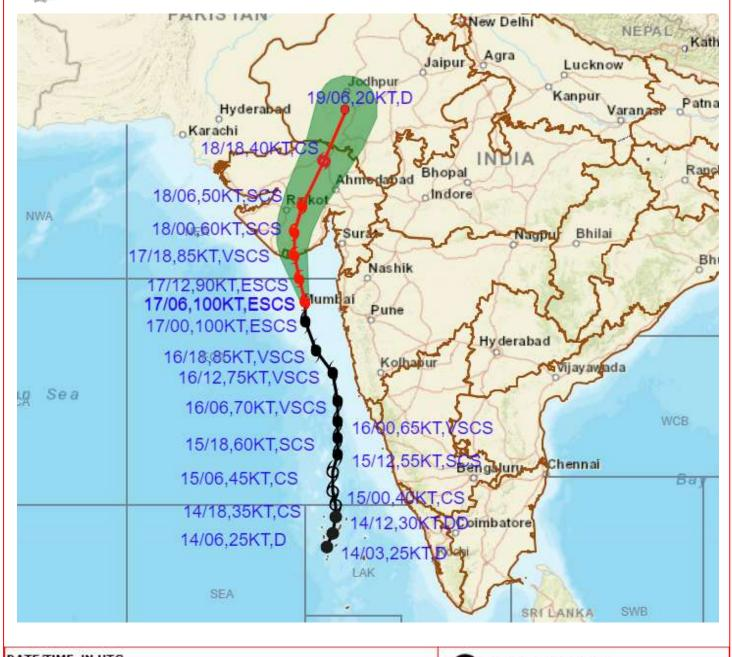
TIME OF ISSUE: 1730 HRS IST

DATE/TIME (IST) OF OBSERVATION	BASED ON 17-05-2021 (1630 HRS IST)
LOCATION LATITUDE/LONGITUDE	THE EXTREMELY SEVERE CYCLONIC STORM ' TAUKTAE ' LAY CENTRED AT 1630 HRS IST OF TODAY, THE 17TH MAY 2021 OVER EASTCENTRAL & ADJOINING NORTHEAST ARABIAN SEA, NEAR LAT.20.0°N AND LONG. 71.3°E ABOUT
	 190 KM WEST-NORTHWEST OF MUMBAI (MAHARASHTRA), 90 SOUTHEAST OF DIU
CURRENT INTENSITY NEAR CENTRE	170-180 KMPH GUSTING TO 200 KMPH
PAST MOVEMENT	EXTREMELY SEVERE CYCLONIC STORM ' TAUKTAE ' MOVED NORTH-NORTHWESTWARDS WITH A SPEED OF 17 KMPH DURING PAST 06 HOURS
FORECAST MOVEMENT, INTENSITY AND LANDFALL	IT IS LIKELY TO MOVE NORTH-NORTHWESTWARDS AND CROSS GUJARAT COAST BETWEEN PORBANDAR & MAHUVA (BHAHVNAGAR DISTRICT) EAST OF DIU DURING THE NIGHT (2000- 2300 IST) OF 17 TH MAY WITH MAXIMUM SUSTAINED WIND SPEED OF 155-165 KMPH GUSTING TO 185 KMPH. LIGHT TO MODERATE RAINFALL AT MOST PLACES WITH
FORECAST RAINFALL	HEAVY TO VERY HEAVY FALLS AT A FEW PLACES WITH HEAVY TO VERY HEAVY FALLS AT A FEW PLACES AND EXTREMELY HEAVY FALLS AT ISOLATED PLACES VERY LIKELY OVER SAURASHTRA, DIU AND ADJOINING GUJARAT REGION ON 17 TH & HEAVY TO VERY HEAVY FALLS AT A FEW PLACES OVER GUJARAT REGION AND HEAVY TO VERY HEAVY FALLS AT ISOLATED PLACES OVER SAURASHTRA ON 18 TH MAY. ISOLATED HEAVY TO VERY HEAVY RAINFALL ALSO LIKELY OVER KUTCH DURING THE SAME PERIOD.
FORECAST WIND SPEED (KMPH)	GALE WIND SPEED REACHING 70-80 KMPH GUSTING TO 90 KMPH IS PREVAILING ALONG AND OFF SOUTH GUJARAT & DAMAN AND DIU COASTS. IT IS LIKELY TO INCREASE BECOMING GALE WINDS SPEED REACHING 155-165 KMPH GUSTING TO 185 KMPH ALONG & OFF GUJARAT COAST (AMRELI, BHAVNAGAR) JUNAGARH, GIR SOMNATH AND 120 -


	140 KMPH GUSTING TO 165 KMPH OVER BHARUCH, ANAND, SOUTH AHMEDABAD, BOTAD, 90 -100 KMPH GUSTING TO 120 KMPH OVER DEVBHOOMI DWARKA, JAMNAGAR, PORBANDAR, RAJKOT, MORBI, KHEDA DISTRICTS OF GUJARAT FROM TODAY EVENING TILL 18 TH EARLY MORNING. GALE WINDS SPEED REACHING 80-90 KMPH GUSTING TO 100 KMPH LIKELY TO PREVAIL ALONG & OFF DADRA, NAGAR HAVELI, DAMAN, VALSAD, NAVSARI, SURAT, SURENDRANAGAR, DISTRICTS FROM 17 TH EVENING TILL 18 TH MORNING.
FORECAST STORM	TIDAL WAVE ABOVE ASTRONOMICAL TIDE IS LIKELY TO
SURGE	INUNDATE COASTAL AREAS AS PER DETAILS BELOW:
	ABOUT 3 - 4 METER (M) OVER ANAND & AMRELI, GIR
	SOMNATH, DIU, BHAVNAGAR, 2-3 M OVER BHARUCH,
	SOUTHERN PARTS OF AHMEDABAD, 1-2 M OVER SURAT,
	NAVSARI, VALSAD, AND 0.5 - 1M OVER THE REMAINING
	COASTAL DISTRICTS OF GUJARAT DURING THE TIME OF LANDFALL.
REALISED WEATHER	HEAVY TO VERY HEAVY RAINFALL IS CONTINUING OVER
	NORTH KONKAN INCLUDING MUMBAI. IT WILL CONTINUE FOR
	NEXT 12 HRS,
COASTAL	RAINFALL REPORTED DURING 0830 TO 1430 HOURS IST OF
MAHARASHTRA	TODAY: MUMBAI (COLABA): 17.9 CM, SANTACRUZ: 16.9 CM,
	JUHU AIRPORT: 21.5 CM, RAM MANDIR: 17.2 CM, MIRA ROAD:
	13.0 CM, ALIBAGH:9.9 CM AND DHANU:5.0 CM
REALISED WEATHER	RAINFALL HAS COMMENCED OVER COASTAL AREAS OF
	GUJARAT & DIU. IT IS LIKELY TO INCREASE FROM TONIGHT.
	WIND REPORTED AT 1630 HOURS IST OF TODAY:
GUJARAT & DIU	PORBANDAR: 40 KMPH, DIU: 37 KMPH, BHAVNAGAR: 29 KMPH AND DWARKA: 22 KMPH



OBSERVED AND FORECAST TRACK ALONGWITH CONE OF UNCERTAINTY OF EXTREMELY SEVERE CYCLONIC STORM "TAUKTAE" OVER EASTCENTRAL ARABIAN SEA BASED ON 0600 UTC OF 17TH MAY, 2021



DATE/TIME IN UTC IST=UTC + 0530 L: LOW PRESSURE AREA WML: WELL MARKED LOW PRESSURE AREA D: DEPRESSION (17-27 KT) DD: DEEP DEPRESSION (28-33 KT) CS: CYCLONIC STORM (34-47 KT) SCS: SEVERE CYCLONIC STORM (48-63KT) VSCS: VERY SEVERE CYCLONIC STORM (64-89 KT) ESCS: EXTREMELY SEVERE CYCLONIC STORM (90-119 KT) SuCS: SUPER CYCLONIC STORM (≥ 120 KT)

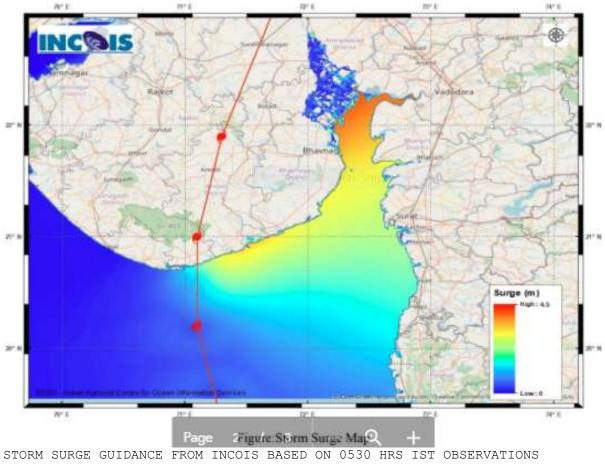


OBSERVED AND FORECAST TRACK ALONGWITH CONE OF UNCERTAINTY OF EXTREMELY SEVERE CYCLONIC STORM "TAUKTAE" OVER EASTCENTRAL ARABIAN SEA BASED ON 0600 UTC OF 17TH MAY, 2021

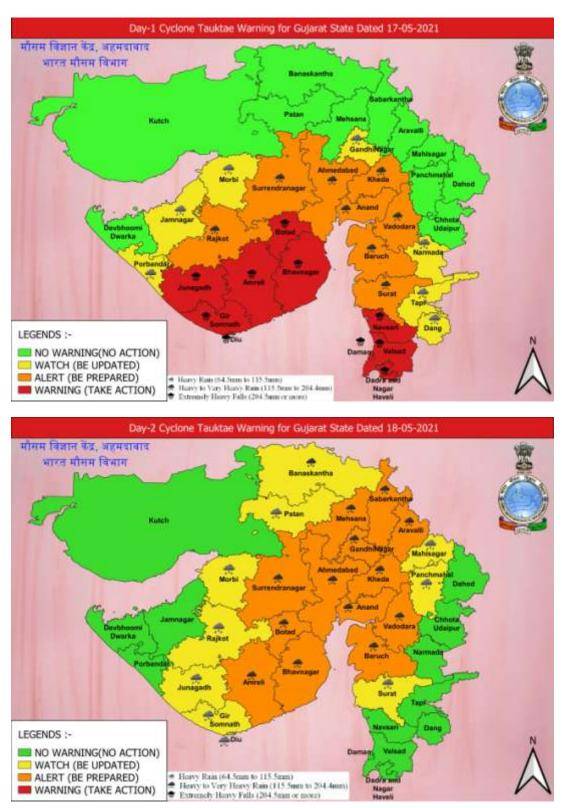
4	1138 5 6	Jaipur Agra Lucknov
5	Hyderabad	19/06,20KT,D Kanpur Va
man	Karachi	1 per 5 francemen
at	18/18,40KT,CS	Ahmedabad Bhopal
	18/06,50KTSCS	No. No. And and
NWA	18/00,60KT,SCS	Four Nagpur Bhilai
		18 85KT,VSCS Nashik
<i></i>	17/12,90KT,ESCS	milat ~ ~ ~ ~ ~ ~ ~ ~ ~ ~ ~ ~ ~ ~ ~ ~ ~ ~ ~
- X.	17/06,100KT,ESCS	Pune S S Pas
	17/00,100KT,ESCS	Hyderabad
	16/18,85KT,VSCS	16/1275KT,VSCS
ablag Sea		
WCA.	16/06,70KT,VSC	
	15/18,60KT,SCS	16/60,65KT,VSCS
		15/12 55KT, SC Bengalum Chennai
	15/06,45KT,CS	\$ 15/00,40KT,CS
	14/18,35KT,CS	: 14/12,30 T,DD: oimbatore
	14/06,25KT,D	
		• 14/03,25KT, DK 4
	SEA	LAK S S
WA	JEA	

LESS THAN 34 KT
6 34.47 KT
OBSERVED TRACK
FORECAST TRACK
CONE OF UNCERTAINTY
AREA OF MAXIMUM SUSTAINED WIND SPEED:
28-33 KT (52-61 KMPH)
34-49 KT (62-91 KMPH)
50-63 KT (92-117 KMPH)
2 ≥ 64 KT (≥118 KMPH)

IMPACT OVER THE SEA					
MSW (knot/kmph)	Impact	Action			
28-33 (52-61)	Very rough seas	Total suspension of fishing operations			
34-49 (62-91)	High to very high seas	Total suspension of fishing operations			
50-63 (92-117)	Very high seas	Total suspension of fishing operations			
≥ 64 (≥118) Phenomenal		Total suspension of fishing operations			



and the second s	HEIGHT INFORM	Open	with -		
MANDAL/TALUK	DISTRICT	STATE / UNION TERRITORY	NEAREST PLACE OF HABITATION	STORM SURGE (m)	EXPECTED INUNDATION EXTENT (km)
Khambhat	Anand	Gujarat	Mitli	3.0-4.5	Upto 9.15
Bhavnagar	Bhavnagar	Gujarat	Narbad	3.0-4.2	Upto 2.90
Rajula	Amreli	Gujarat	Patva	2.1-3.8	Upto 1.08
Mundra	Bhavnagar	Gujarat	Vadgam	3.5-3.7	Upto 1.36
Jafarahad	Amreli	Gujarat	Rohisa	1.9-3.5	Upto 0.23
Vagra	Bharuch	Gujarat	Harinagar	1.8-3.4	Upto 0.88
Mahuva	Bhavnagar	Gujarat	Gadhada	1.6-3.3	Upto 0.31
Talaja	Bhavnagar	Gujarat	Talaja	1.6-3.2	Upto 0.39
Bharuch	Bharuch	Gujarat	Kasva	1.9-3	Upto 0.19
Hanset Mahal	Bharuch	Gujarat	Kantiyajal	1.7-3	Upto 4.41
Olpad	Surat	Gujarat	Vansva	2.1-2.7	Upto 1.16
Una	Junagadh	Gujarat	Una	0.8-2.7	Upto 0.56
Hazira	Surat	Gujarat	Hajira Ina (ina)	1.8-2.6	Upto 1.33
Chorasi	Surat	Gujarat	Bhimpor	0.8-2.5	Upto 2.31
Navsari	Navsari	Gujarat	Borsi	1.5-2.4	Upto 0.64
Gandevi	Navsari	Gujarat	Mendhar	1.9-2.1	Upto 1.26
Valsad	Valsad	Gujarat	Malvan	1.6-2.1	Upto 0.51
Daman	Daman	Daman and Diu	Daman	1.4-1.8	Upto 0.12
Umargam	Valsad	Gujarat	Umargam	1.6-1.7	Upto 0.21
Dahanu	Palghar	Maharashtra	Narpad	0.7-1.5	Upto 1.05
Palghar	Palghar	Maharashtra	Akkarpatti	0.5-1.2	Upto 0.75
Diu	Diu	Duman and Diu	Diu	0.9-1.1	Upto 0.32
Vasai	Palghar	Maharashtra	Jalsar	0.6-1.1	Upto 1.13
Wada	Thane	Maharashtra	Juchandra	1_1-1_1	Upto 0.21
Borsad	Anand	Gujarat	Tithor	1.4-1.5	Upto 0.52
Alibag	Raigath	Maharashtra	Ranjankhar Davali	0.3-0.9	Upto 1.90
Bombay	Mumbai City	Maharashtra	Greater Bombay	0.7-0.9	Nil
Kodinar	Gir Somnath	Gujarat	Chhara	0.4-0.8	Upto 0.32
Panvel	Raigarh	Maharashtra	Gavhan	0.7-0.8	Upto 0.72
Uran	Raigath	Maharashtra	Jasai	0.7-0.8	Upto 2.40
Murud	Raigarh	Maharashtra	Borli	0.5-0.7	Upto 0.21
Dapoli	Ratnagiri	Maharashtra	Tadachakond	0.4-0.5	Upto 0.11
Mandangarh	Ratnagiri	Maharashtra	Danda	0.4-0.5	Nil



HEAVY RAINFALL WARNING FOR GUJARAT STATE FOR 17TH AND 18TH MAY

WIND WARNING FOR GUJARAT STATE FROM 17TH NIGHT TO 18TH MAY

